

推进推进

THE THE

5

7571

10 m




Artist's impression

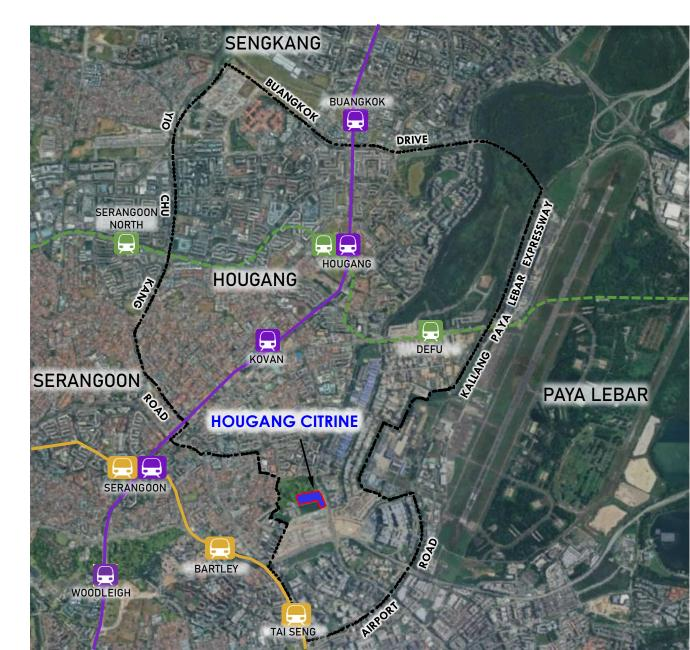




Hougang Town | Overview

- Variety of commercial and recreational options, including Punggol Park
- Greater convenience with completion of Cross Island Line Phase 1 (CRL1) in 2030, linking Hougang to Pasir Ris and Bright Hill

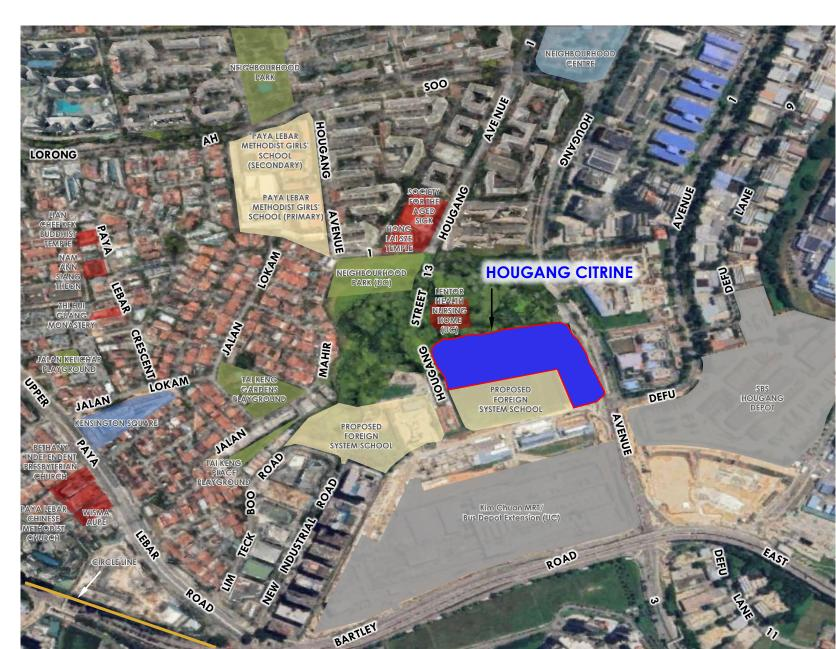






Hougang Town | Amenities around Hougang Citrine

- Neighbourhood Centre at Hougang Avenue 1
- Hougang Hainanese Village
 Centre (Hawker Centre)
- Upcoming Neighbourhood
 Park along Hougang Street 13



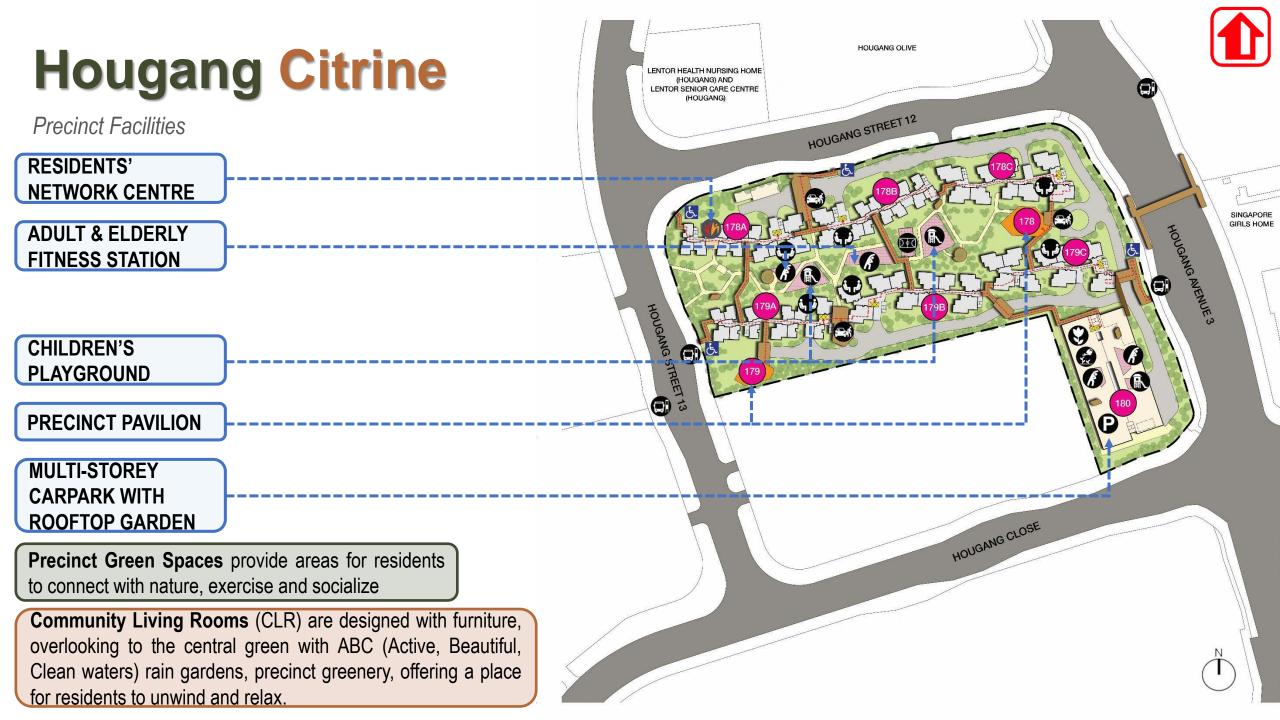


Hougang Citrine

Hougang Citrine is located at Hougang bounded by Hougang Avenue 3 on the East, Hougang Street 13 on the West. Abutting on the North is Hougang Olive BTO at Hougang Street 12.

- The name 'Hougang Citrine' takes its name from the warm, orange shades of the development's façade.
- Featuring a range of recreational facilities, such as playgrounds, adult and elderly fitness stations, and a roof garden atop the Multi-Storey Car Park (MSCP). A residents' network centre will also be located within the development.







Hougang Citrine





The colour palette for the development's façade was inspired by nature's expression of the season, in the colours of leaves from shades of orange and brown to green creating a strong precinct identity.

Gable end feature walls facing Hougang Avenue 3 are painted in feature colours and patterns creating a visual rhythm.



Hougang Citrine



The development enjoys panoramic view within the central open space with a variety of recreational and communal activities for the residents such as children's playground, fitness corners, resting shelters, therapeutic garden which are further complemented by lush greenery and open spaces.

Welcome to your NEW HOME Hougang Citrine



生生

Artist's impression